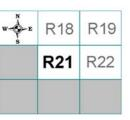
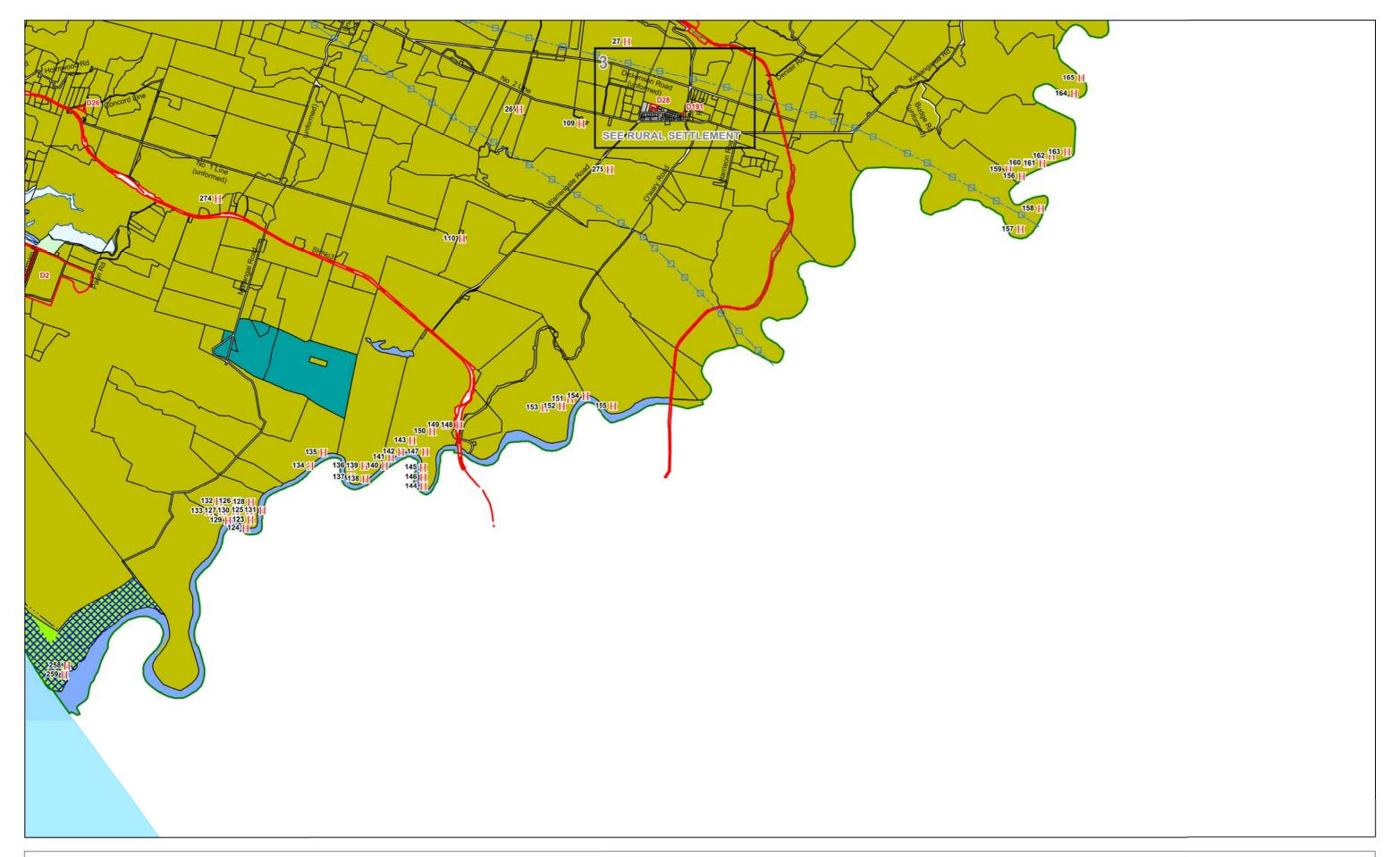


Wanganui District Planning Maps

Scale 1:50,000 (note: This scale is retained only if printed as A3)

PROPOSED Rural 21



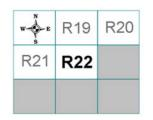


Wanganui District Planning Maps

Scale 1:50,000 (note: This scale is retained only if printed as A3)

if printed as A3)

PROPOSED Rural 22





Wanganui District Planning Maps

© 2004 Copyright Wanganui District Council. Cadastral information is derived from Land Information NZ Core Records System (CRS) CROWN COPYRIGHT RESERVED