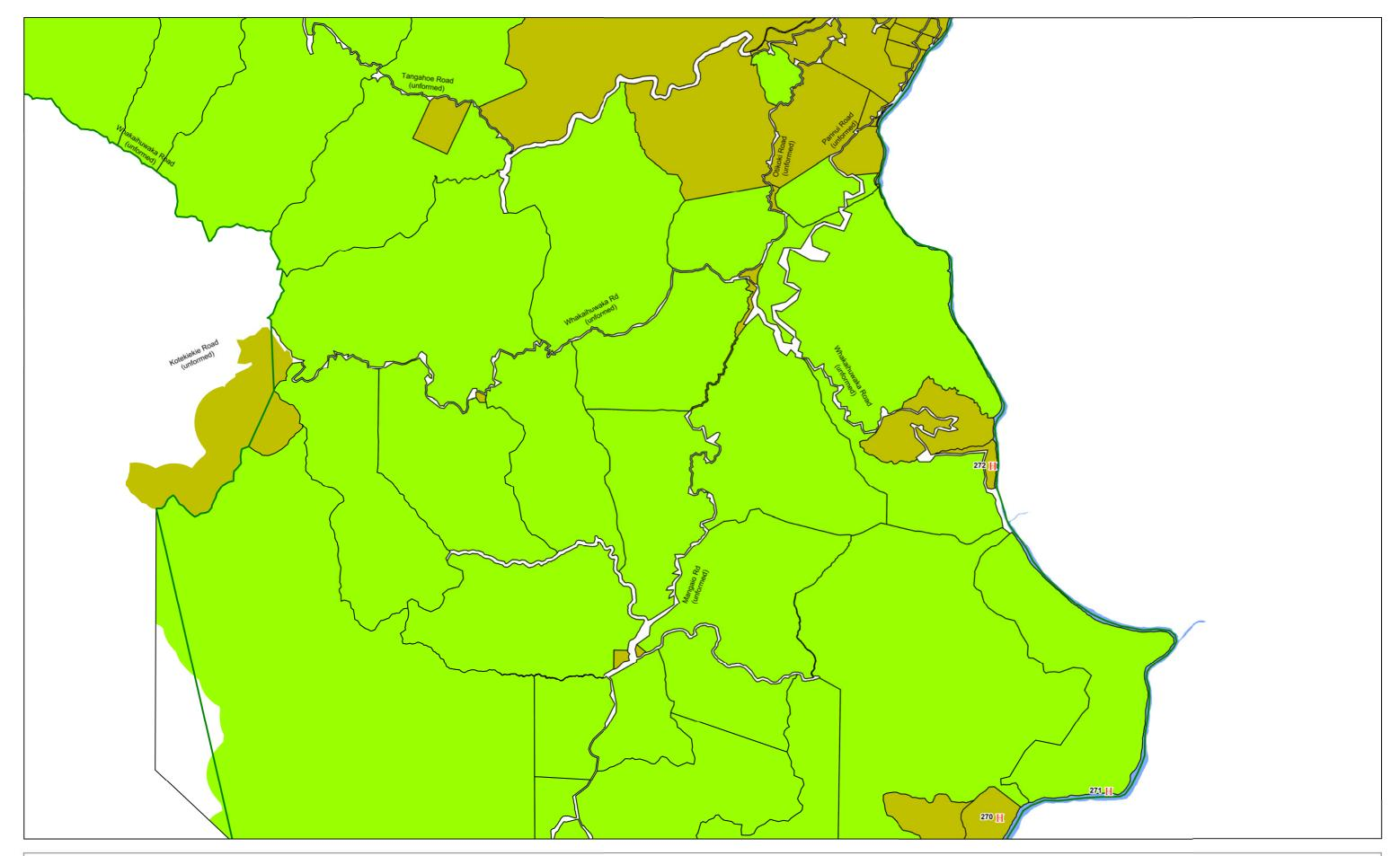


Scale 1:50,000 (note: This scale is retained only if printed as A3)

© 2012 Copyright Wanganui District Council Cadastral Information is dirived from Land Information NZ Core Records System (CRS) CROWN COPY RIGHT RESERVED.

PROPOSED Rural 2

| W E | | |
|-----|----|--|
| R1 | R2 | |
| R3 | R4 | |

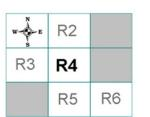


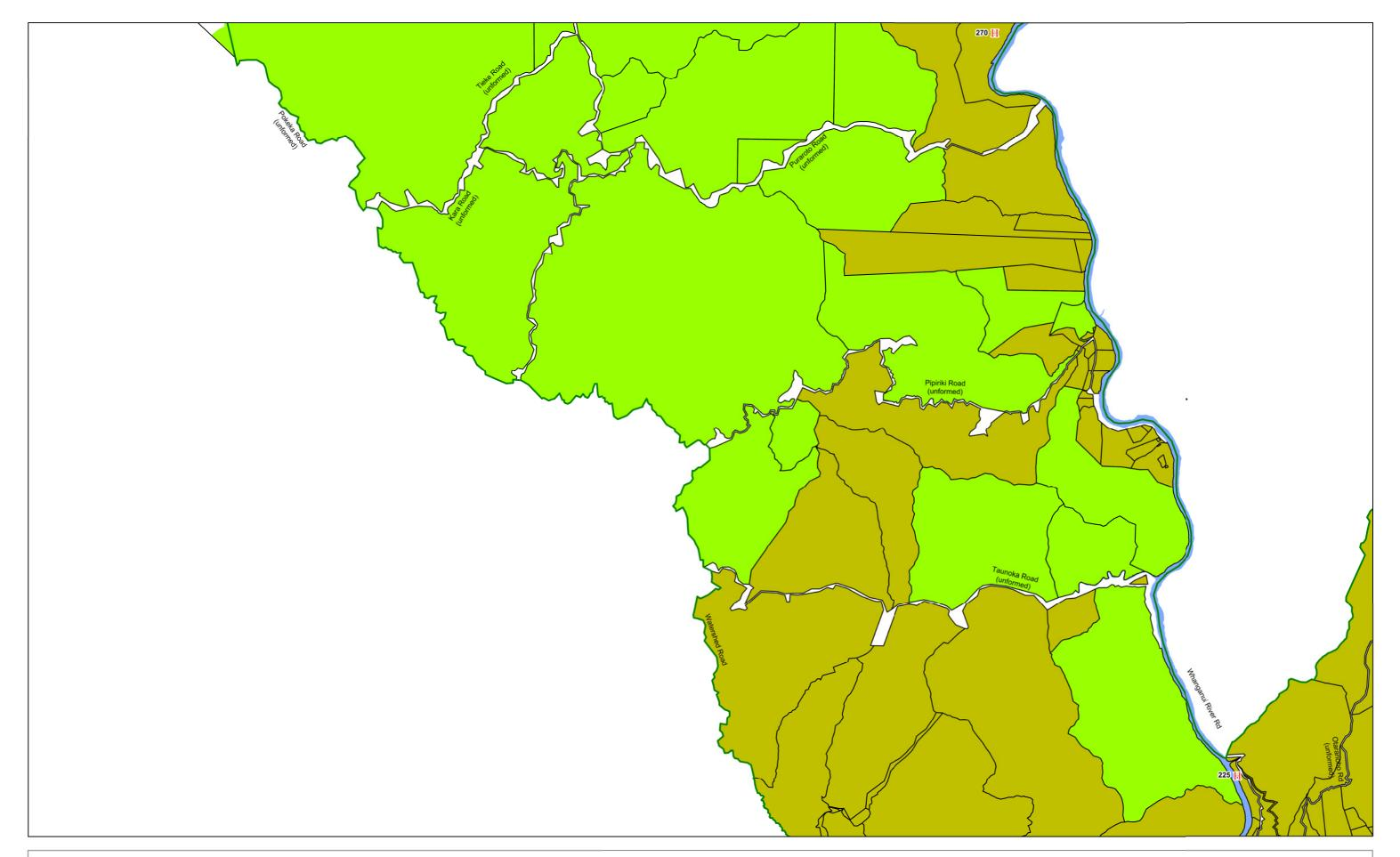
Scale 1:50,000 (note: This scale is retained only if printed as A3)

y if printed as A3)

© 2012 Copyright Wanganui District Council Cadastral Information is dirived from Land Information NZ Core Records System (CRS) CROWN COPY RIGHT RESERVED.

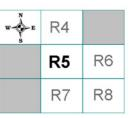
PROPOSED Rural 4





Scale 1:50,000 (note: This scale is retained only if printed as A3)

PROPOSED Rural 5



| © 2012 Copyright Wanganui District Council | Cadastral Information is dirived from Land Information | NZ Core Records System (CRS) CROWN COPY RIGHT RESERVED. |
|--|--|---|
|--|--|---|



© 2004 Copyright Wanganui District Council. Cadastral information is derived from Land Information NZ Core Records System (CRS) CROWN COPYRIGHT RESERVED